







Kimley»Horn

Wabash River Greenway Corridor Master Plan Team



Funding Partners: Wabash Heartland
Innovation Network and North
Central Health Services





Planning Consulting Team: Design, Engineering, Engagement

Wabash River Greenway **Steering Committee**

Fountain County

Tim Shumaker Fountain County Commissioner

Robert Shepard Former Mayor of Attica

Dale White Western Indiana Community Foundation

Lori Jordan Fountain County Soil and Water Conservation District

Tippecanoe County

Tom Murtaugh Tippecanoe County Commissioner

John Collier Lafayette Economic Development Department

Stan Lambert Wabash River Enhancement Corporation

Allen Nail Tippecanoe County Parks

Pulaski County

Fred Kasten Panhandle Pathway Trail Group

John Bawcum Panhandle Pathway Trail Group

Cass County

Arin Shaver Logansport / Cass County Planning

Janet Fawley Logansport Parks & Recreation Dept

Mercedes Brugh Trail Advocate, Little Turtle Waterway

Carroll County

Anita Werling Mayor, City of Delphi

Dan McCain Wabash & Erie Canal Association

Bonnie Maxwell Heartland Heritage

David McCain Trails Advocate

Warren County

Sharon Hutchison Warren County Council

Michele Stucky Warren County Community Foundation

Ben Dispennett Warren County Economic Development

Steve Eberly Wabash River Heritage Corridor

Commission

Don't forget to Enter the Raffle!

- Use the QR code to navigate to our website
- 2. Complete at least 3 of the 6 Surveys
- 3. Fill in your info at the bottom of the sheet
- Turn in to any Wabash
 River Greenway
 representative
- 5. Stick around for the raffle drawing at 8pm!





To participate scan the QR code or visit:

wabashrivergreenway.com/ engagement-survey/



Fill out at least 3 of the following surveys for a chance to win one of two giftcards to Wildcat Canoe and Kayak Too!

Each giftcard redeemable for the rental of one canoe or two kayaks!

Getting Around

Natural Resources/

Safety

Bike and Pedestrian Facilities

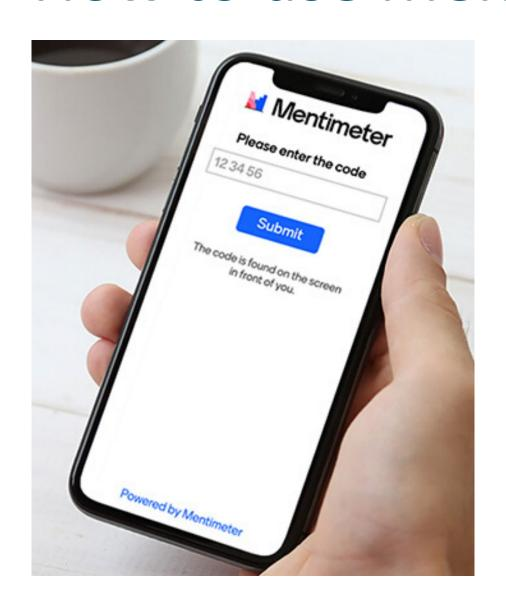
Arts, Culture, History

The River

Name: Your Name

Email: yourname@email.com

How to use Mentimeter



- 1. Go to Menti.com
- 2. Enter the Code 'XXXX XXXX'
- 3. Click 'Submit'



Project Scope

Corridor Master Plan

- Resource Inventory & Analysis
- Needs & Benefits
- Public Involvement
- Design & Routing
- Cost Estimating
- Promotion
- Master Plan Documentation
- Pilot Projects

Project Website

WabashRiverGreenway.com

- Home for Public Engagement and project Promotion
- Access Mapping & Documents
- Highlight History & Cultural Information
- Showcase Partnerships



Library Pop-Up Boards











PULASKI

MONTGOMERY









Destination Trail Benefits



Regional Trail Case Studies

Trail	Location	Trail Type	Major Destinations
Katy Trail	Missouri	Rail Trail	Columbia, St. Louis, Jefferson City
Great Allegheny Passage	Pennsylvania, Maryland	Rail Trail	Pittsburgh
Cardinal Greenway	Indiana	Rail Trail	Muncie







Primary Benefits of Regional Destination Recreation Trails



Primary Benefits of Regional Destination Recreation Trails




TRAIL TOWNS

Capturing Trail-Based Tourism —













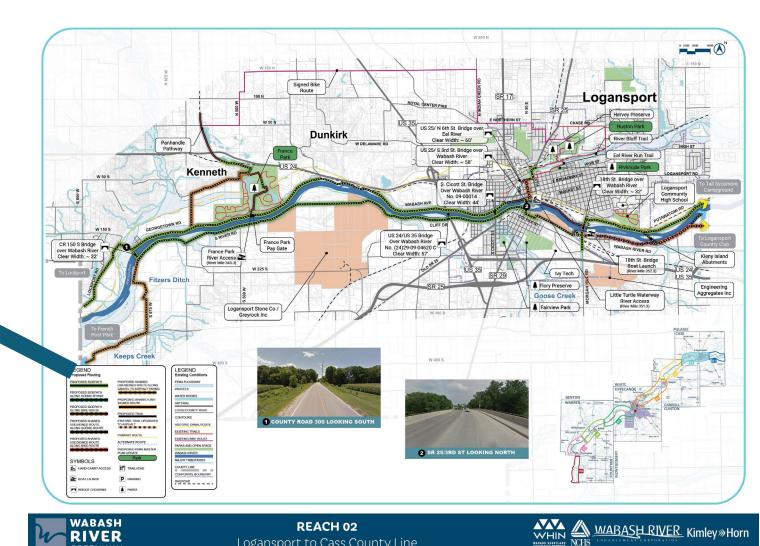
Facility Types & Greenway Amenities





Mapping Line Types





Logansport to Cass County Line

August 17th, 2021

Trails













Side Paths



Urban Shared Use







Rural Signed Bike Route









Bridge Crossings

Symbol:







Trailheads

- Public Restrooms
- Parking
- Bike Parking
- Repair Station
- Signage/Wayfinding










Water Trails & Access

- Canoe/Kayak
- Boat Launch



Go to www.menti.com

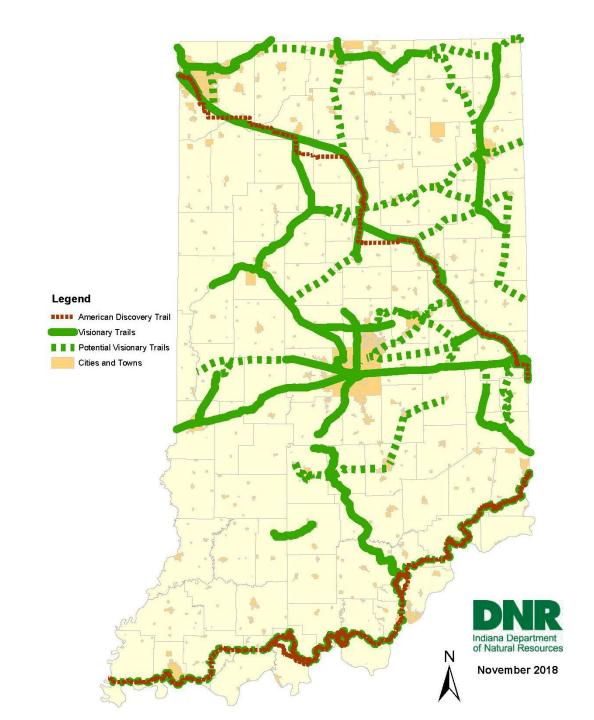


Mapping



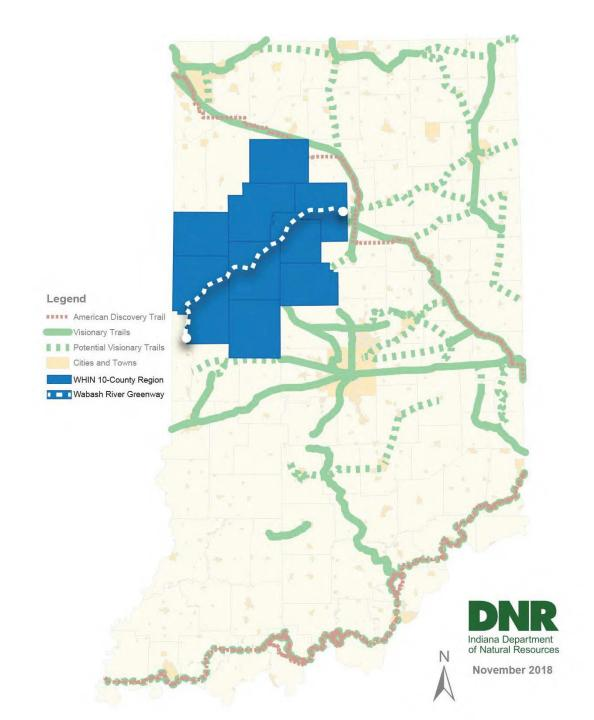
State of IndianaVisionary Trails Map

• 2018 Map update



State of IndianaVisionary Trails Map

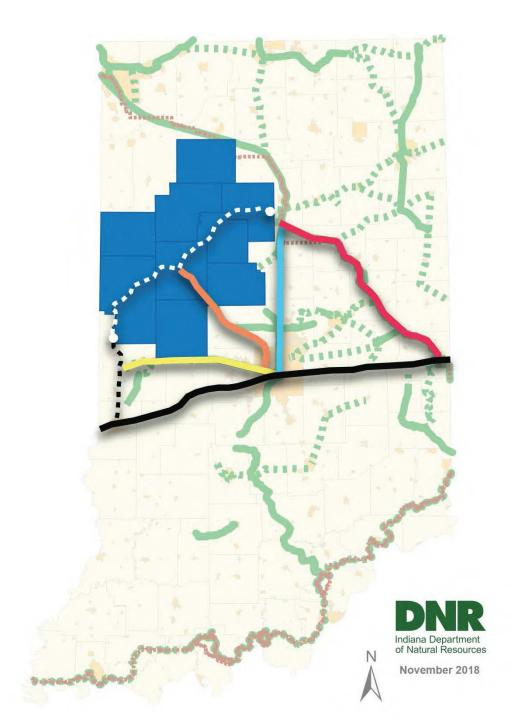
- 2018 Map update
- Wabash River Greenway will complete west central Indiana visionary trails loop
- 10 county reach



State of IndianaVisionary Trails Map

Legend

- American Discovery Trail
- Visionary Trails
- Potential Visionary Trails
- Cities and Towns
- WHIN 10-County Region
- ■ Wabash River Greenway
- ■ Future Wabash River Greenway
- National Road Historic
 Trail
- BIG 4 Trail
- B&O Trail
- Monon / Nickel Plate Trail
- Cardinal Greenway /
 Great American Rail Trail

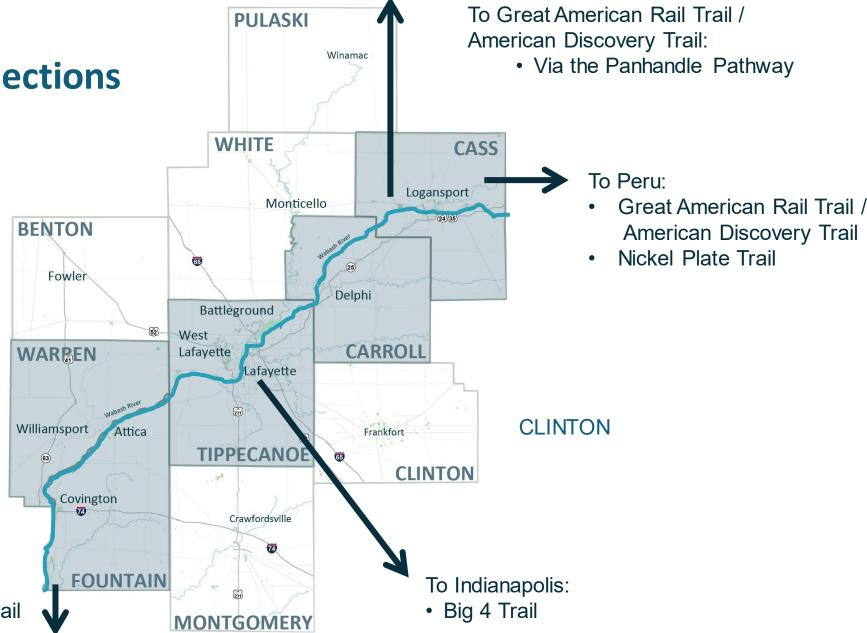


Regional Trail Connections

• 10 counties

 Connected via Resource Amenity Corridors

Major trail connections

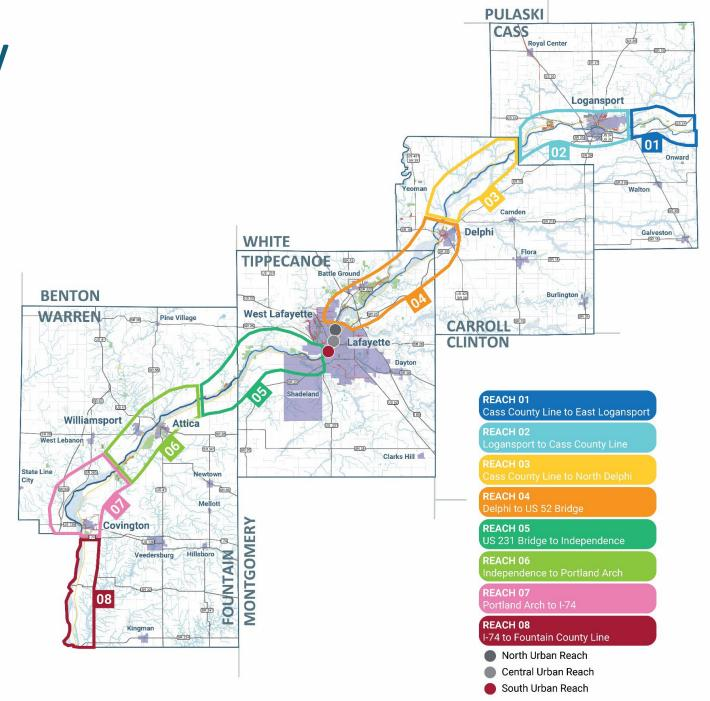


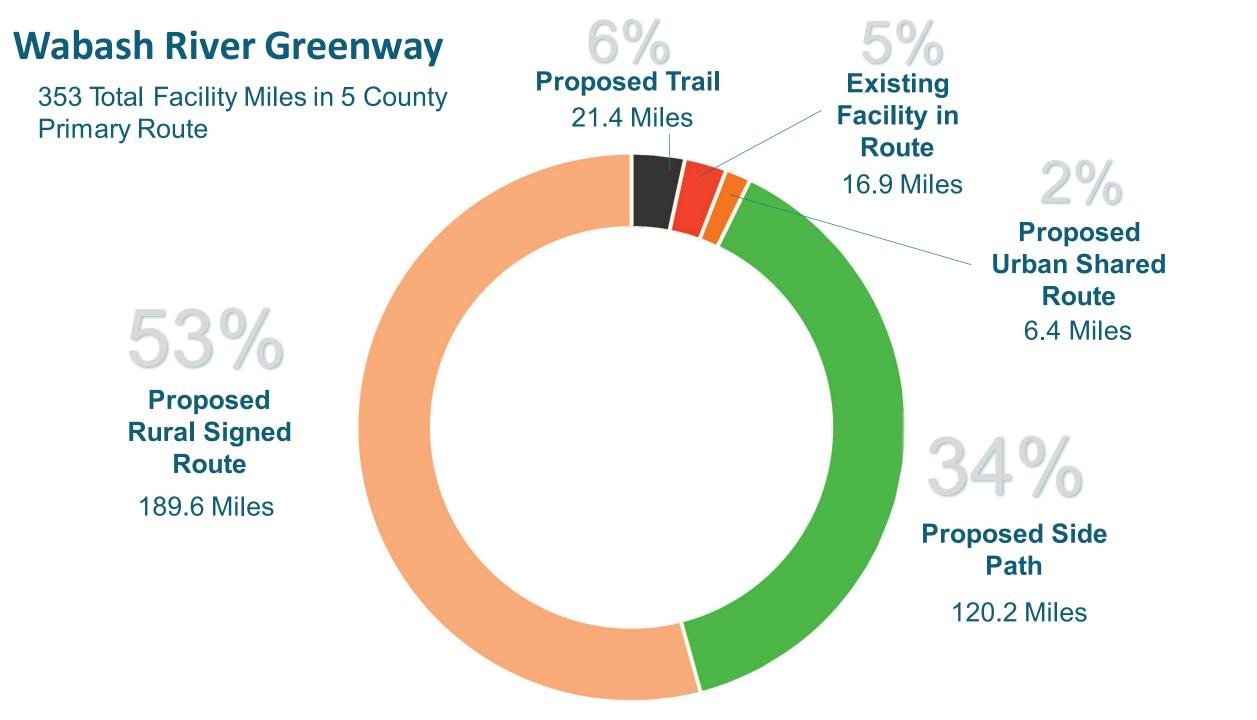
To Terre Haute:

National Road Heritage Trail

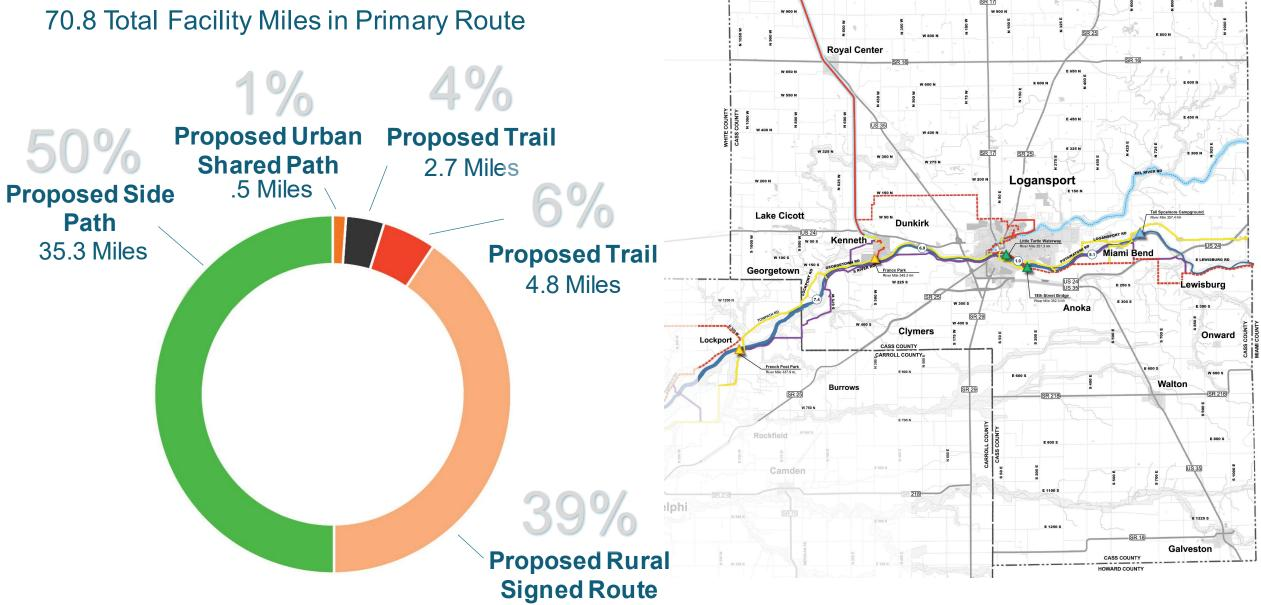
Wabash River Greenway

- 90-mile Destination Trail
- 5 counties
- 8 'Trail Towns'
 - Logansport
 - Delphi
 - Battle Ground
 - Lafayette
 - West Lafayette
 - Attica
 - Williamsport
 - Covington





Cass County

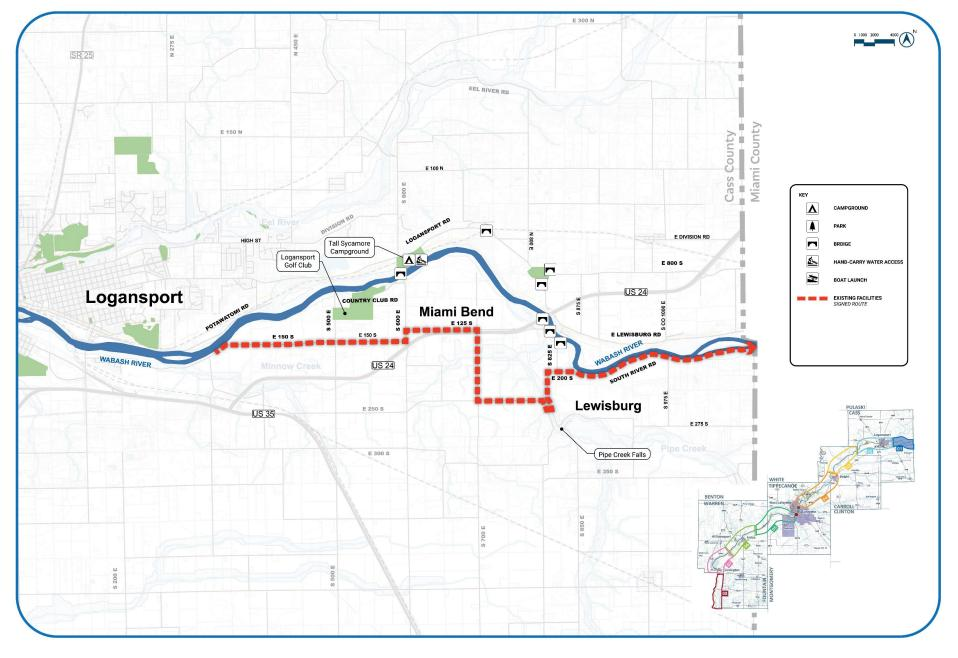


27.5 Miles

Routing

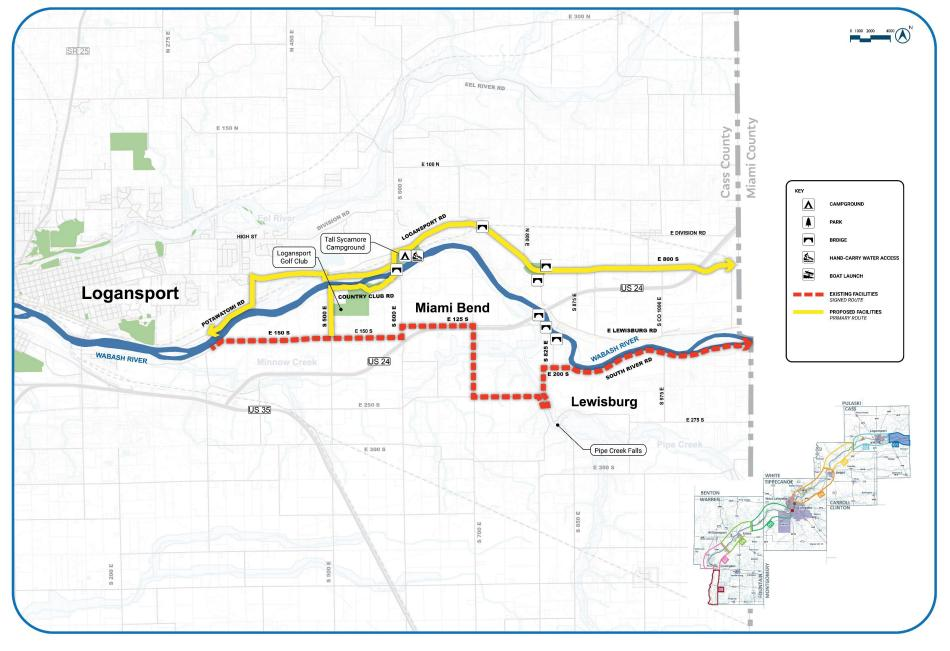


Cass County Line to East Logansport



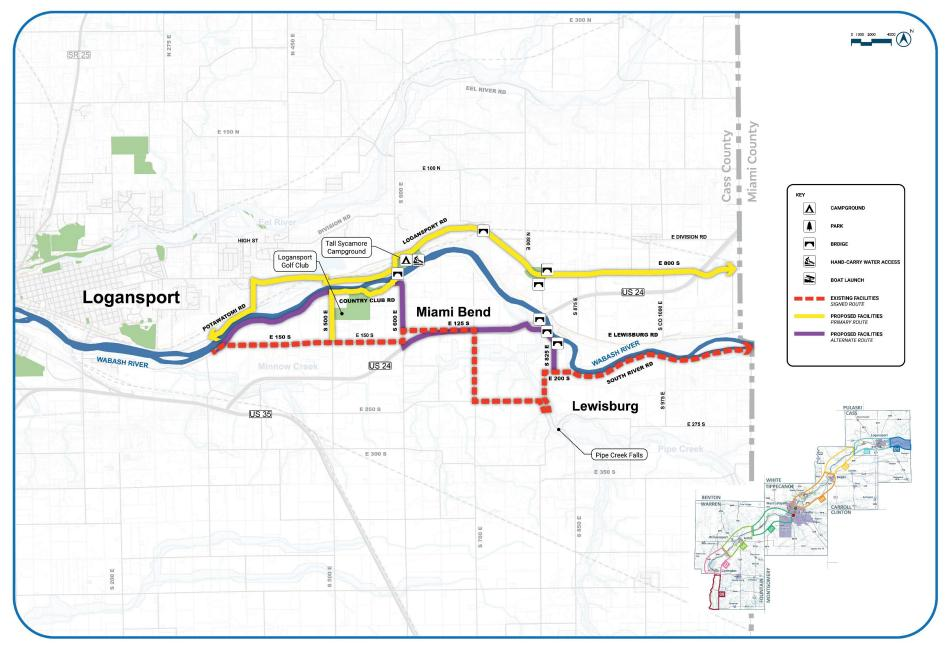
Reach 01

Cass County Line to East Logansport



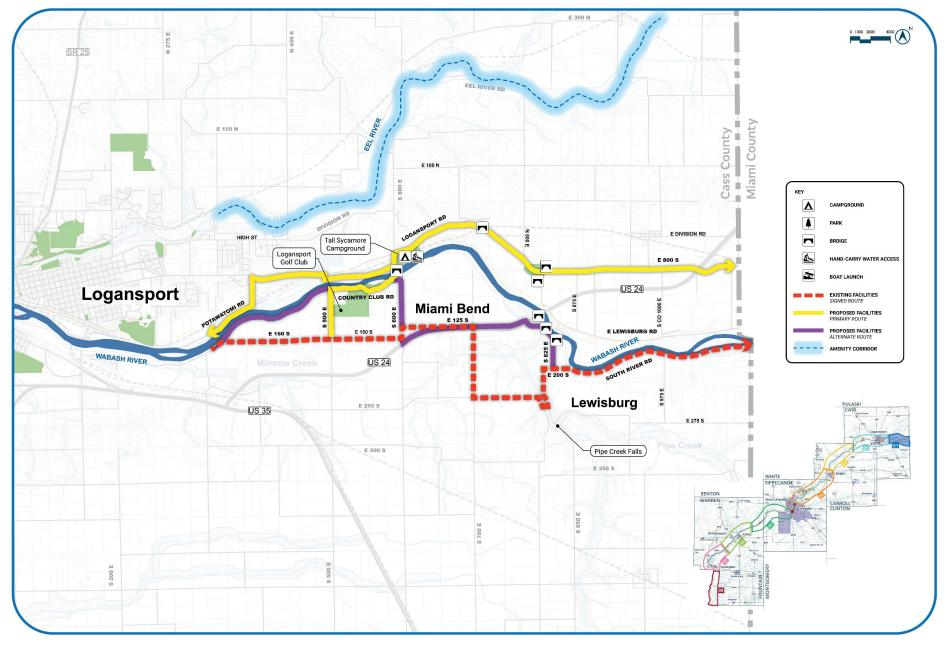
Reach 01

Cass County Line to East Logansport

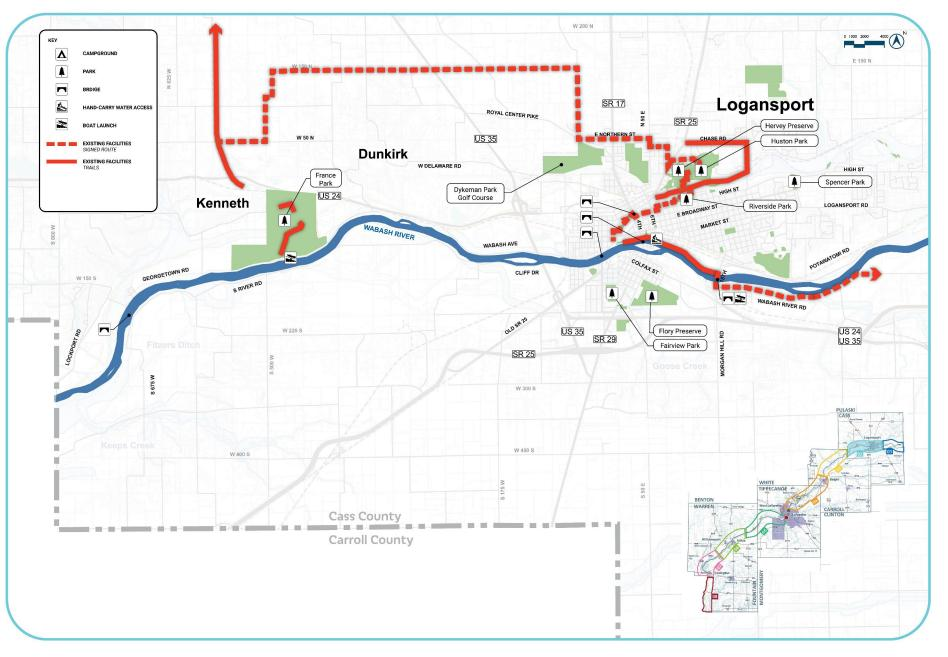


Reach 01

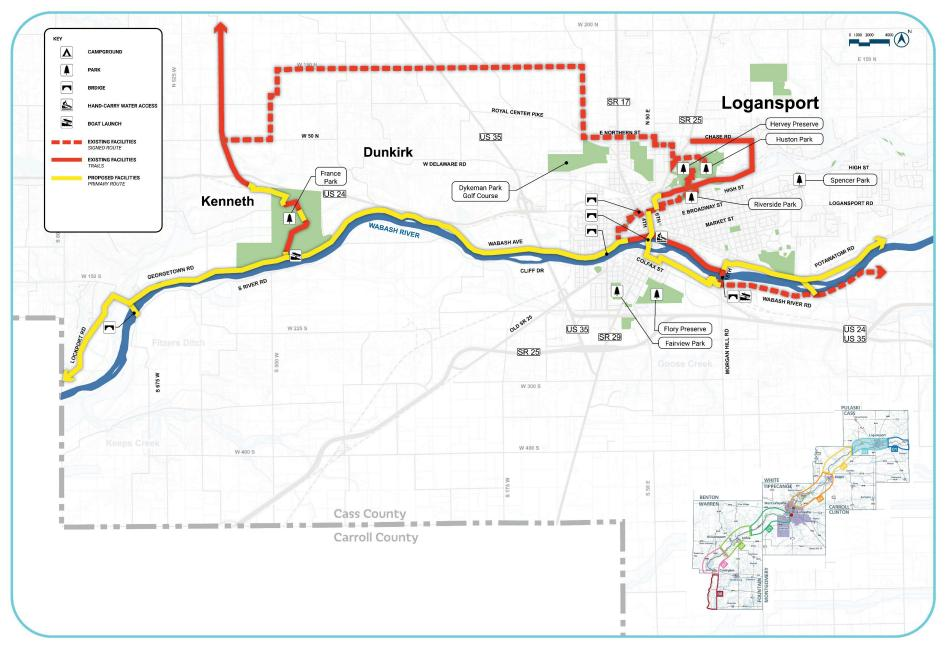
Cass County Line to East Logansport



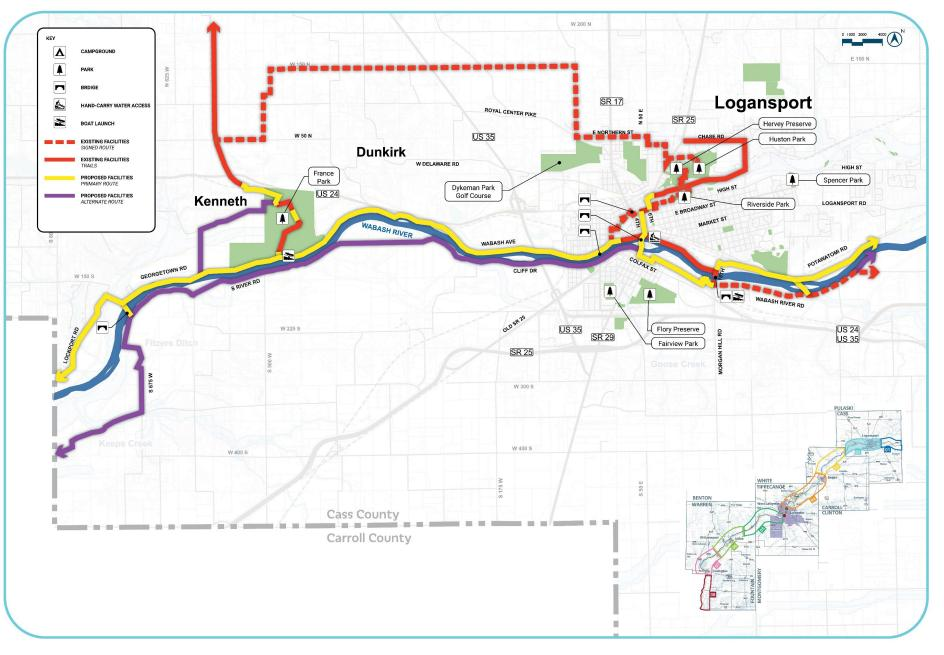
Reach 01



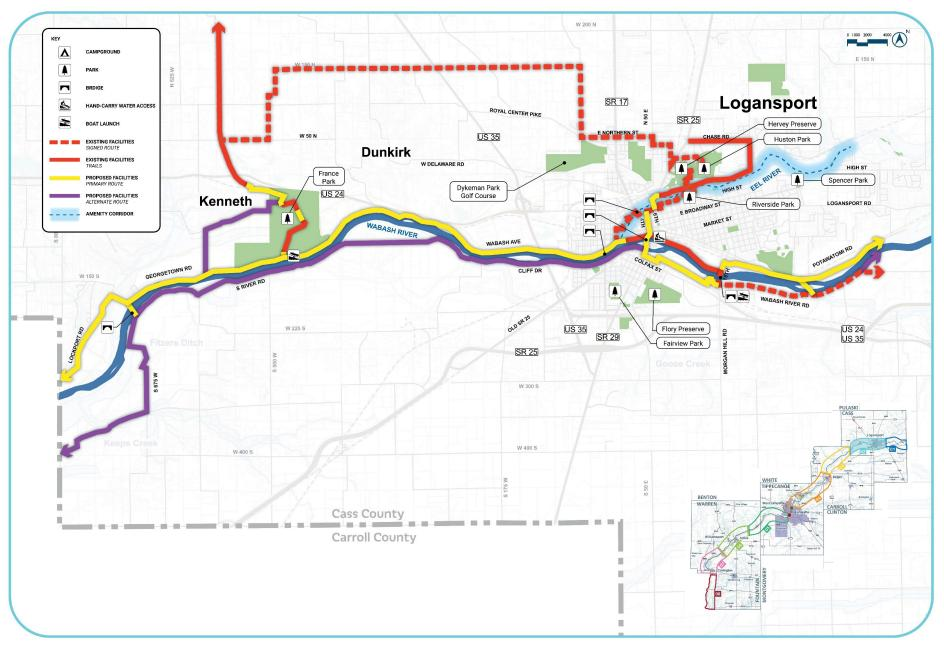
Reach 02



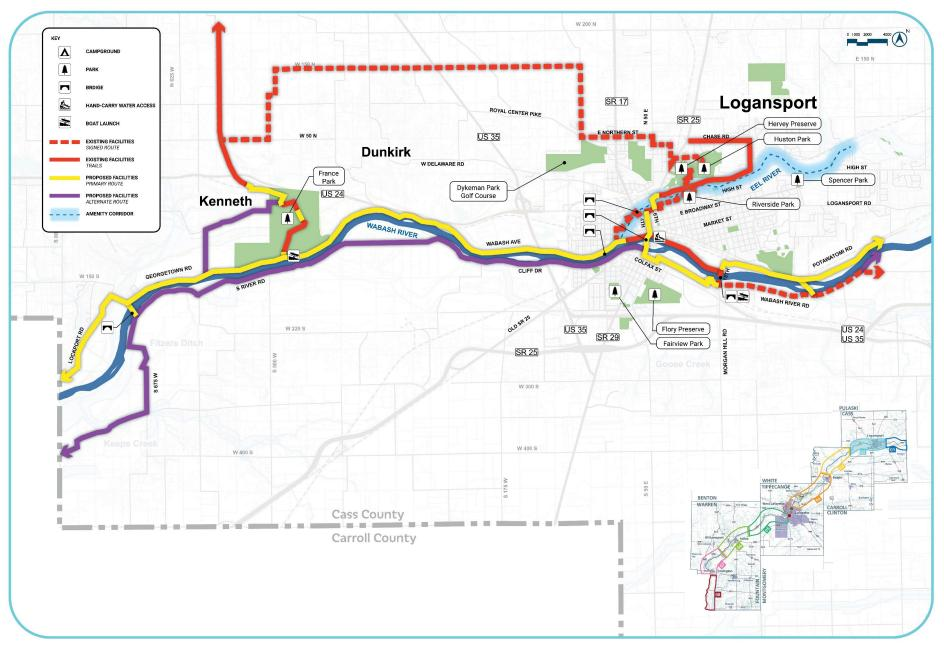
Reach 02



Reach 02




Reach 02




Reach 02

Go to www.menti.com









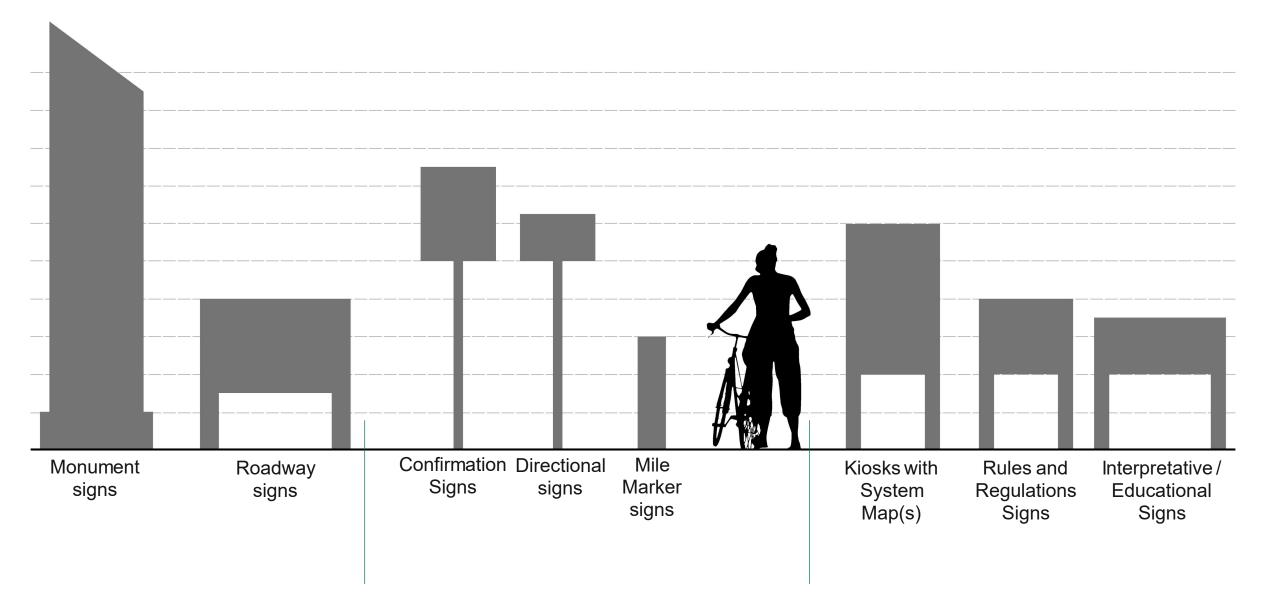








Trail Wayfinding Elements and Roles



Wayfinding Signage



Pilot Projects



Pilot Project Criteria

- 'Shovel Ready'
- Popular with Community support
- Funding is identified and attainable
- Land is acquired or has a willing seller / partner
- Environmental conditions are favorable
- Beneficial timing with other development projects






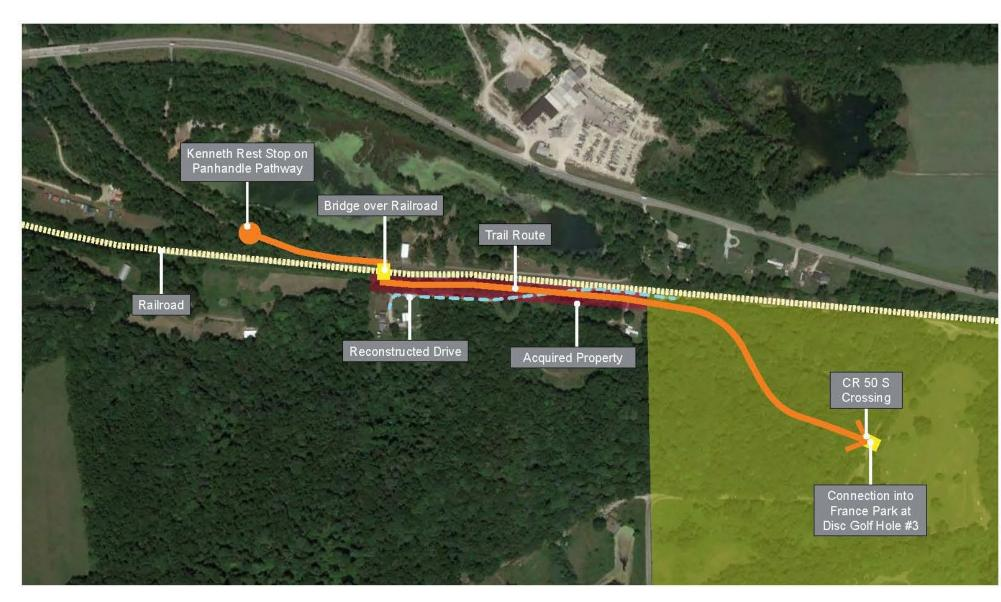
Pilot Projects Little Turtle Waterway Extension to France Park **TARGETED COUNTY UPDATES** Panhandle Pathway extension to France Park Downtown Loop Trail + Park for CARROLL Delphi to Battleground / Prophetstown State Park Downtown Logansport North River Road Looped Trail North Reach Central Reach Projects and Upgrades Enhanced Trail System and New Carrollton Road South River Road Kerber Property Trailhead WARREN Cicott Park Water Access Delphi to Prophetstown to Lafayette The Falls to Ouabache Park B South Reach Schematic Design The Falls to the Wabash River paved trail **TIPPECANOE** Covington Circle Trail Portland Arch

FOUNTAIN

Cass County – Panhandle Pathway to France Park



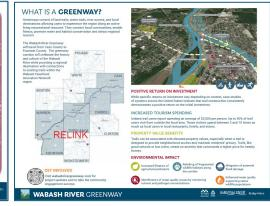




Meet Us at the Boards for More Information and Discussion!

















Join Us Soon for the Raffle Drawing!

Thank you!







To participate scan the QR code or visit:

wabashrivergreenway.com/ engagement-survey/



Fill out at least 3 of the following surveys for a chance to win one of two giftcards to Wildcat Canoe and Kayak Too!

Each giftcard redeemable for the rental of one canoe or two kayaks!

Getting Around

Natural Resources/

Safety

Bike and Pedestrian Facilities

Arts, Culture, History

The Rive

Name: Your Name

Email: _yourname@email.com